<u>Relating Rural Access Index</u> and Poverty in the Philippines

Justin Angelo O. Bantang

Statistical Specialist II Philippine Statistics Authority

6th International Conference on Big Data for Official Statistics 01 September 2020 (via Zoom)

Slide 1 of 18

Outline

- I. Introduction
- II. Methodology
- **III.** Results and Discussion
- IV. Ways Forward

1. Introduction

- The Sustainable Development Goals (SDGs) is a set of goals, targets, and indicators that the UN member states agreed to pursue attainment by the year 2030.
 - Primary aim: inclusive and sustainable life for every people, regardless of their gender, age, race, and other vulnerabilities and the protection of the planet and the environment
- One of the many SDG indicators is SDG 9.1.1. -"Proportion of the rural population who live within 2 kilometer of an all-season road" or RURAL ACCESS INDEX (RAI).

1. Introduction (cont.)

- RAI is an indicator that can help policymakers craft plans and projects towards rural development in terms of road accessibility which may help in poverty alleviation.
- This presentation aims to provide the following:
 - 1. Rural access index for the Philippines (regional and provincial level)
 - 2. Comparison of RAI with the poverty statistics of the Philippines

2. Methodology

What data and software are needed?	
1. Administrative boundary maps (regional and provincial level)	PSA
2. Map with urban-rural classification	PSA
3. Road network map	PSA
4. Gridded population map (2015)	WorldPop
5. QGIS software	
6. 2015 Poverty Estimates (regional and provincial level)	PSA

2. Methodology (cont.)

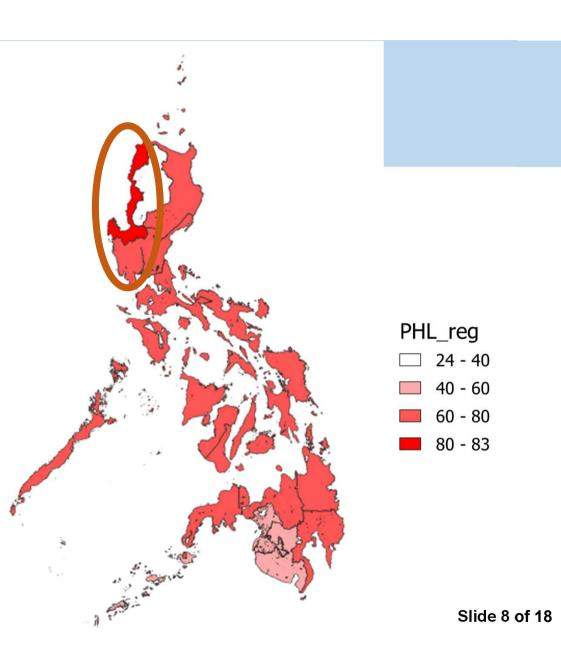
- The generation of RAI is divided into three parts:
 - 1. Estimation of the rural population at the desired administrative level
 - 2. Estimation of the rural population living within the 2-km radius from an all-season road
 - 3. Actual computation of RAI from the results of the two prior procedures

2. Methodology (cont.)

 For the comparison of RAI and poverty statistics, correlation coefficient will be calculated on the regional and provincial level.

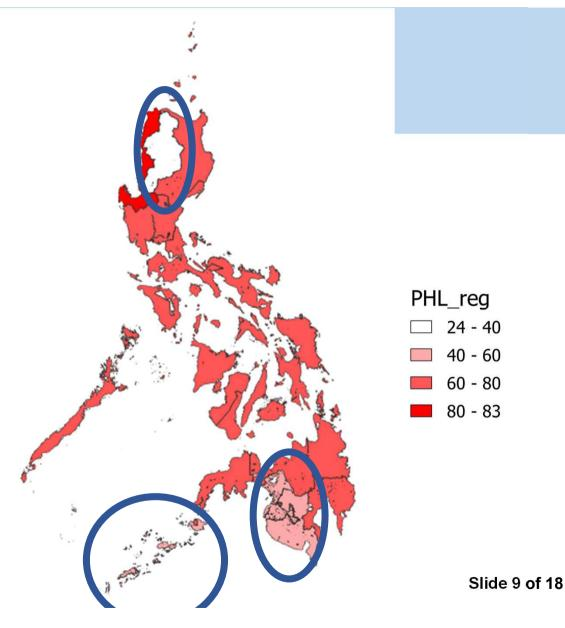
3. Results and Discussion

 Region I (83.159%) has the highest RAI followed by Region III (78.114%).



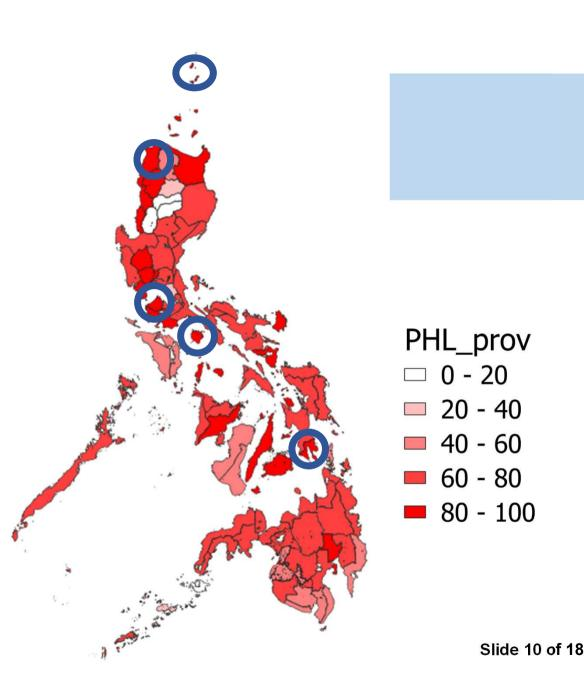
3. Results and Discussion (cont.)

 On the other hand, Cordillera Administrative Region (23.797%) has the lowest RAI followed by the Autonomous Region in Muslim Mindanao (49.396%).



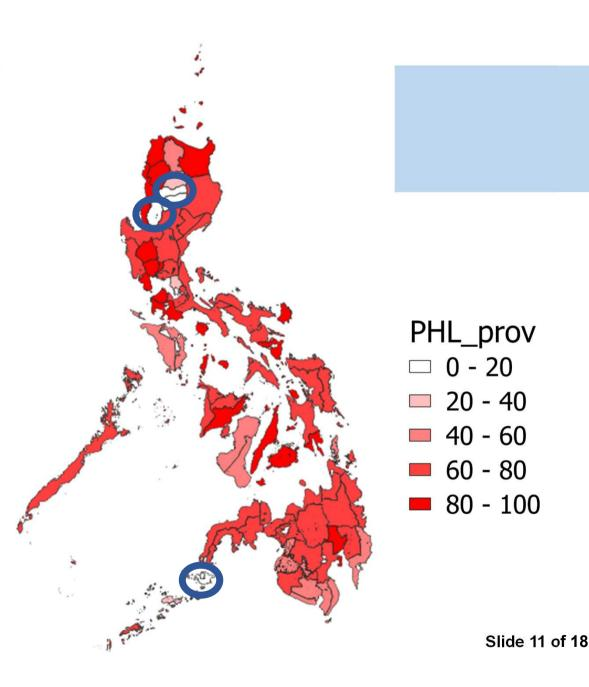
3. Results and Discussion (cont

- The five provinces with the highest RAI are the following:
 - Batanes (96.191%)
 - Marinduque (95.150%)
 - Ilocos Norte (92.480%)
 - Cavite (92.259%)
 - Southern Leyte (91.733%)

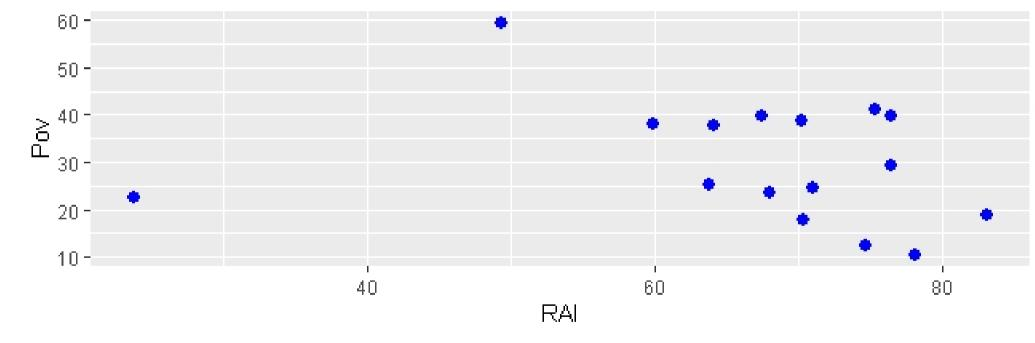


3. Results and Discussion (cont

- The five provinces with the lowest RAI are the following:
 - Basilan (0.000%)
 - City of Isabela* (0.000%)
 - Mountain Province (0.602%)
 - Benguet (1.735%)
 - Ifugao (6.546%)



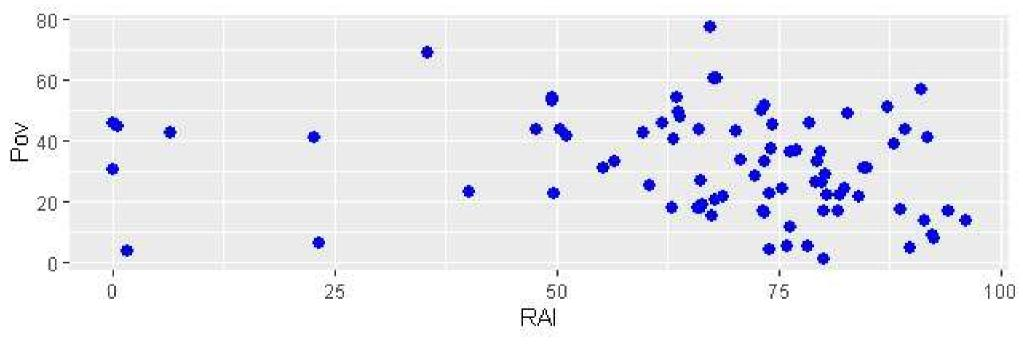
3. Results and Discussion (cont.)



Correlation between regional RAI and regional poverty estimates (2015) = -0.2403008

Slide 12 of 18

3. Results and Discussion (cont.)



Correlation between provincial RAI and provincial poverty estimates (2015) = -0.1927116

Slide 13 of 18

4. Ways Forward

 The methodology used still needs to be refined. Other factors such as elevation and presence of bodies of water needs to be factored in.



Photo from Dreamstime

Slide 14 of 18

4. Ways Forward (cont.)

 The methodology used still needs to be refined. Other factors such as elevation and presence of bodies of water needs to be factored in.



Photo from Getty Images

4. Ways Forward (cont.)

 Developed own modelbased gridded population map and urban-rural distribution maps



Photo from Google Developers

Slide 16 of 18

4. Ways Forward (cont.)

- Policymakers should not fully rely on developing road networks for rural areas to alleviate poverty. Other aspects of the people's lives should be looked into (e.g. employment, education, health, etc.)
 - Do we need to develop more roads to reach rural areas? OR Can we move residents residing in far-flung areas nearer to all-season roads? [Which is more cost-efficient?] - for areas with low RAI
 - For areas with high RAI and high poverty incidence, have we already stopped after building roads?

Thank you!

jaobantang@gmail.com j.Bantang@psa.gov.ph

Slide 18 of 18